Density Map of Trikuta Dialects, an Archeological View

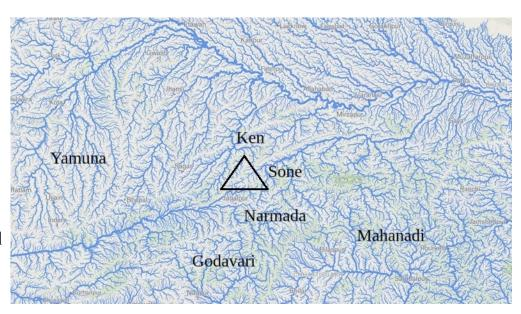
by Potluri Rao In Seattle ©2018 (CC BY 4.0)

Twenty thousand years ago the Kui, Mundari, and Agni people moved to the foot of the Mt. Trikuta in search of dependable perennial rainwater. Their original homelands were submerged by the rising seawater levels caused by the glacial melt.

Kui (DNA H) lived along the Narmada river and spoke the Kui language.

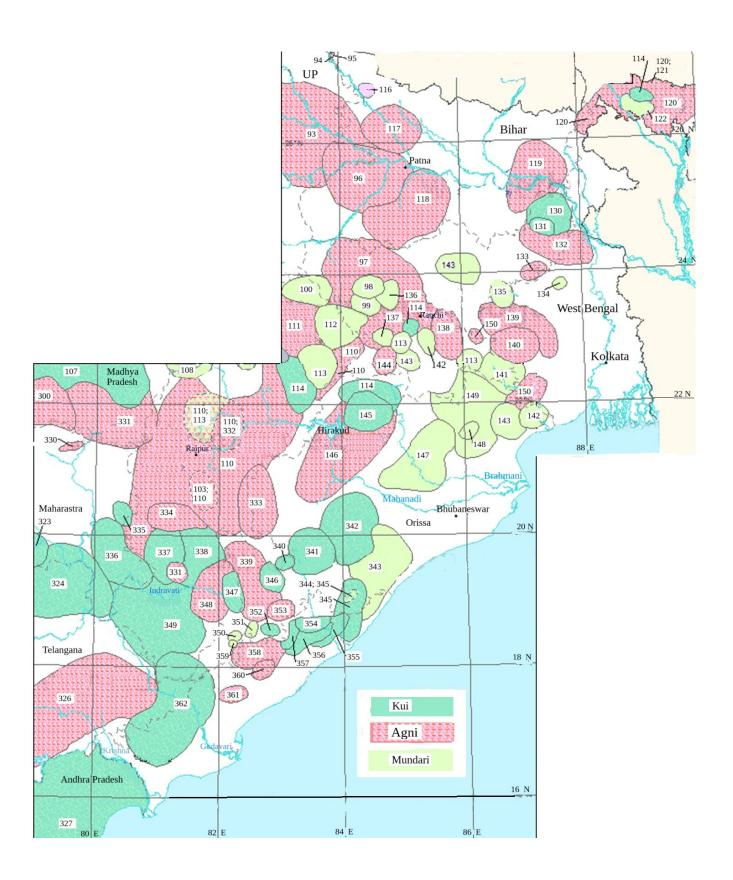
Mundari (DNA O) lived along the Sone river and spoke the Mundari language.

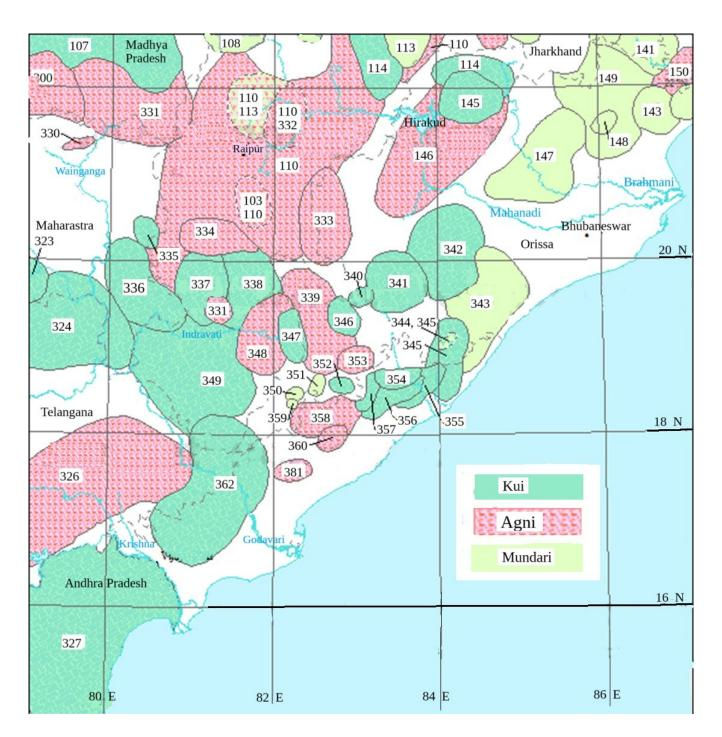
Agni (DNA J2b) lived along the Ken river and spoke the Agni language.



Around 2,200 BCE, there was a global drought that lasted for almost 200 years. The Trikuta basin dried out, and all the three groups were forced to move to the east of the Satpura Range, the Mahanadi river basin called Amarkantak.

The following maps, based on Census 2011 data, present distribution of dialects of the three cultures. They have a fascinating story to tell of Hindu (H, J2b, O) that lived at the Trikuta for 20,000 years in peace and prosperity. They were the only people on the entire subcontinent. They lived only at the Trikuta. They were the now lost ancient Hindu civilization. They were the people who painted the Sunda caves 60,000 years ago. They were the DNA F, the Asia Clade, the Homo Sapiens that followed the migration path of Homo Erectus (Java man). They voluntarily moved out of Ethiopia (Africa) 100,000 years ago, in search of life sustaining dependable perennial rainwater resources. They evolved 200,000 years ago in Africa. They had nothing to do with the Africa or Europe Homo Sapiens.

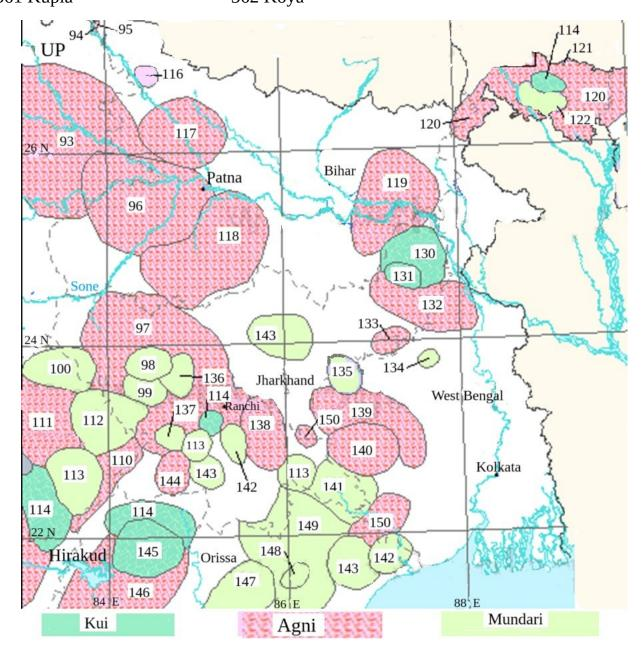




103 Kamar	107 Northern Gondi	108 Bhatola
110 Chhattisgarhi	113 Kharia	114 Kurux
141 Munda	143 Mahali	145 Kisan
146 Sambalpuri	147 Juang	148 Parenga
149 Ho	150 Lodhi	300 Powari
323 Southeastern Kolami	324 Southern Gondi	326 Lambadi
327 Pattanu	330 Chamari	

330 Cnamari

331 Halbi	332 Nahari	333 Bhunjia
334 Mirgan	335 Far Western Muria	336 Maria
337 Western Muria	338 Eastern Muria	339 Desiya
340 Manda	341 Kuvi	342 Kui
343 Sora	344 Juray	345 Savara
346 Pengo	347 Duruwa	348 Bhatri
349 Dandami Maria	350 Bondo	351 Bodo Gadaba
352 Pottangi Ollar Gadaba	353 Bodo Parja	354 Konda-Dora
355 Mukha-Dora	356 Manna-Dora	357 Mudhili Gadaba
358 Adivasi Oriya	359 Gata	360 Reli
361 Kupia	362 Kova	



93 Bhojpuri	94 Chitwania Tharu	95 Kochila Tharu
96 Surjapuri	97 Sadri	98 Asuri
99 Bijori	100 Kodaku	110 Chhattisgarhi
111 Surgujia	112 Korwa	113 Kharia
114 Kurux	116 Newar	117 Domari
118 Magahi	119 Angika	
120 Kamta	121 Toto	122 Mru
130 Sauria Paharia	131 Kumarbhag Paharia	132 Mal Paharia
133 Degaru	134 Koda	135 Dhimal
136 Birhar	137 Turi	138 Panchpargaria
139 Kharia Thar	140 Kudmali	141 Munda
142 Mundari	143 Mahali	144 Majhi
145 Kisan	146 Sambalpuri	147 Juang
148 Parenga	149 Ho	150 Lodhi